

EGNOS Multimodal Adoption Plan 2016

EGNOS Adoption activities in aviation, maritime, rail, agriculture and surveying market segments

EGNOS Service Provision Workshop Warsaw 27th-28th September 2016









Table of Contents

- GSA Adoption Strategy overview
- o EGNOS in Aviation
- o EGNOS in Maritime
- o EGNOS in Rail
- EGNOS in Agriculture
- o EGNOS in Surveying









EGNOS benefits European citizens and businesses

EGNOS brings a huge range of public and commercial opportunities. Below are just a few examples of how EGNOS responds needs of the users in relevant segments



Enables more access to small airports, increases safety and facilitates business across Europe.



Increases the safety of signalling solutions and reduce costs of investments



Enables precise spraying of fertilisers and pesticides, reducing the amount of chemicals



Contributes to a more accurate, reliable and safer navigation



Improves accuracy to sub-meter level without investing in ground infrastructure









Yearly EGNOS Multimodal Adoption Plan integrated in the GSA Adoption Strategy for E-GNSS

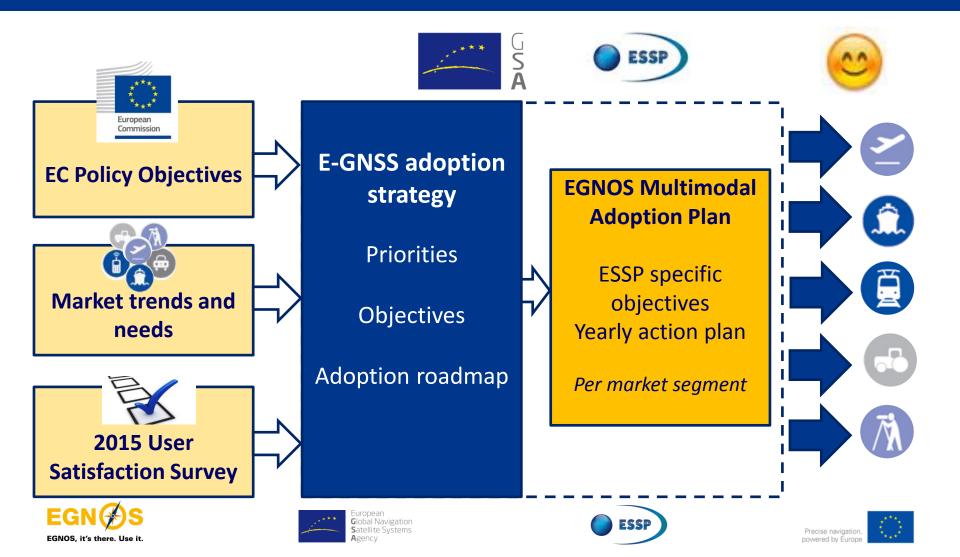


Table of Contents

- GSA Adoption Strategy overview
- o EGNOS in Aviation
- o EGNOS in Maritime
- o EGNOS in Rail
- EGNOS in Agriculture
- o EGNOS in Surveying











EGNOS in aviation

- EGNOS Multimodal Adoption Plan Priorities for 2016
- \circ Objectives reached in 2015 & Objectives for 2016
- Tools & Actions placed to foster EGNOS adoption











EGNOS in aviation

EGNOS Multimodal Adoption Plan Priorities for 2016

- Objectives reached in 2015 & Objectives for 2016
- Tools & Actions placed to foster EGNOS adoption

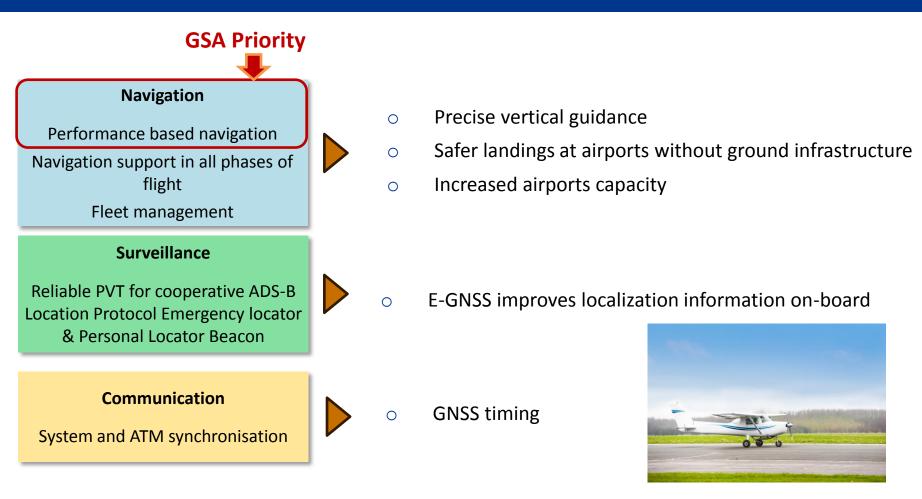








EGNOS IN AVIATION



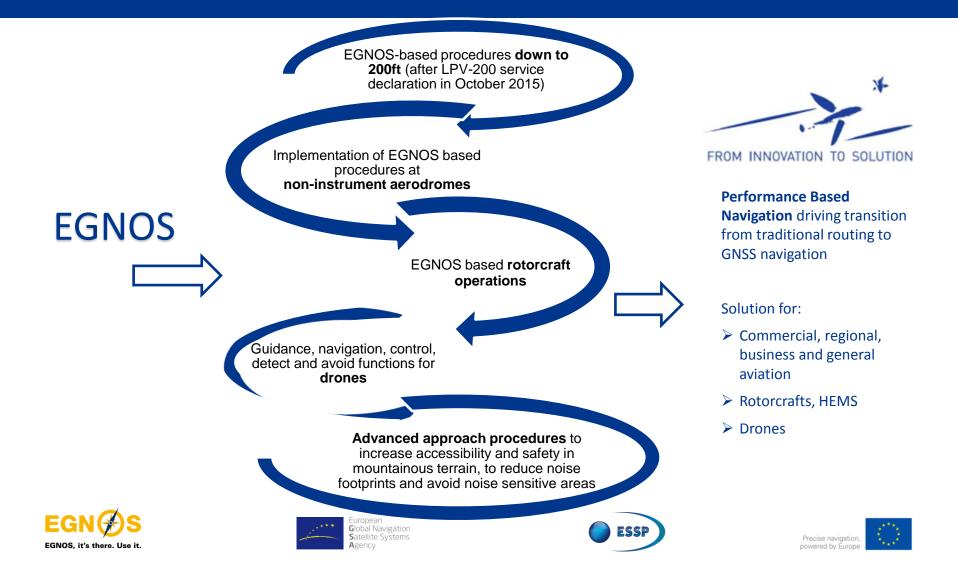
Precise navigatio

powered by Eu

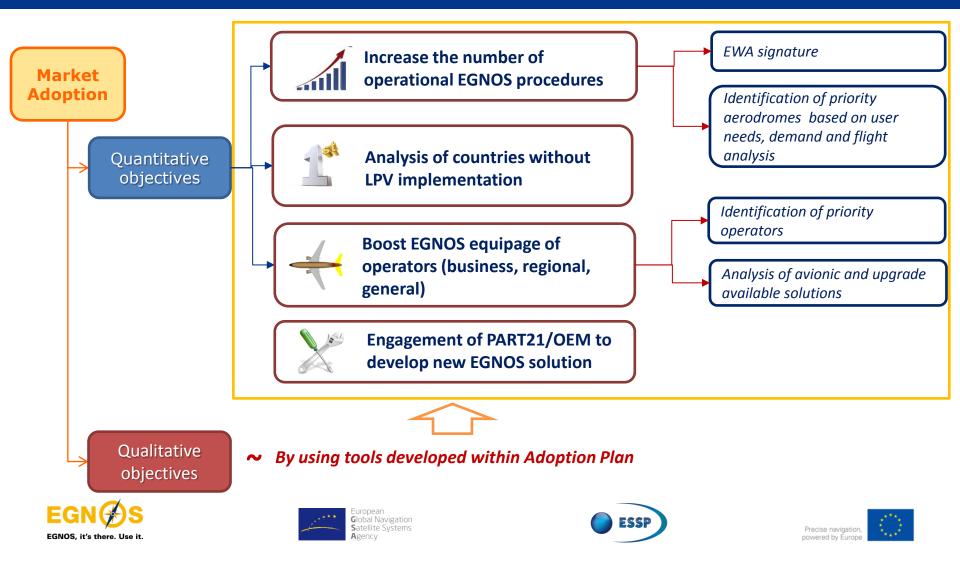




EGNOS IN AVIATION Current market trends

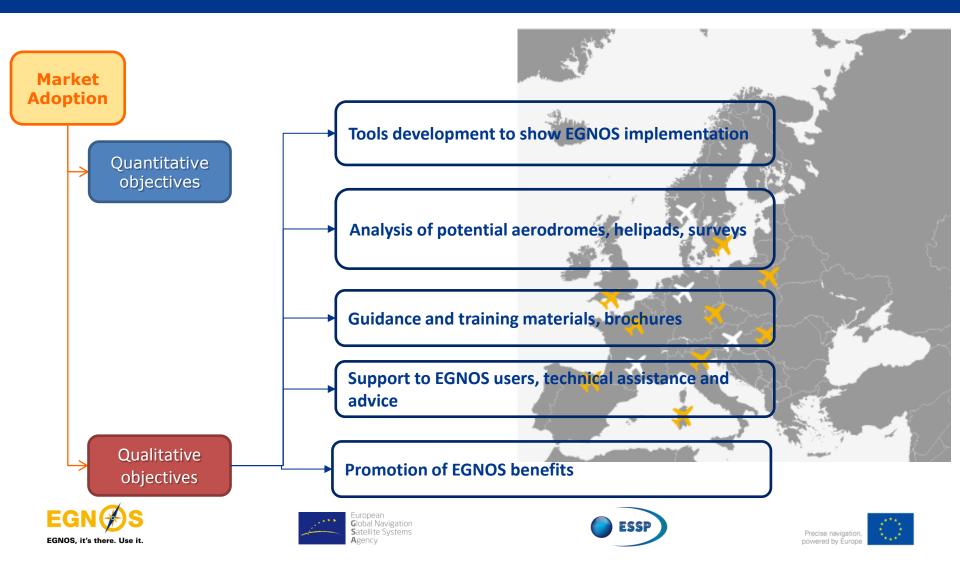


AVIATION EGNOS Multimodal Adoption plan 2016 Priorities (1/2)



AVIATION

EGNOS Multimodal Adoption plan 2016 Priorities (2/2)





EGNOS in aviation

• EGNOS Multimodal Adoption Plan Priorities for 2016

- Objectives reached in 2015 & Objectives for 2016
- Tools & Actions placed to foster EGNOS adoption









AVIATION Objectives reached in 2015











AVIATION Objectives for 2016

More EWAs signed

Target: 50 (cumulated) Today: 47

		Ç.,		
	<i>RO</i>	5		
	19 🐣	5		Discussions paused
- 2 3		<u></u>		Discussions on going
74 /	1 and the second	Ver Star		EWA signed
 E-La	ALC N	100	3	Number of published LPV procedures
3 2 1				No feedback

More published LPVs Target: 375 (cumulated) Today: 296 More planned RWYs Target: 233 Today: 103















EGNOS in aviation

- EGNOS Multimodal Adoption Plan Priorities for 2016
- Objectives reached in 2015 & Objectives for 2016
- Tools & Actions placed to foster EGNOS adoption









AVIATION Actions placed to foster EGNOS adoption

Identification

of relevant

PoC

TECHNICAL WORK

- Active monitoring of LPV plans
- Operational Approval Guidelines
- LPV200 guidance material
- Identifying the STC retrofits available
- SBAS ops. for new manufactured a/c
- Business Cases and Cost-Benefit Analyses
- Technical support to GSA funded projects

PROMOTION

- Workshops
- Dedicated meetings and awareness actions
- Articles in magazines
- Emails/calls
- Events participation

more EWAs, more LPVs published, more aircrafts certified









AVIATION Connecting SBAS capabilities on air & in land

ANALYSIS OF HISTORICAL FLIGHT PLANS



RESEARCH ON A/C SBAS CAPABILITIES



AIRLINES DESTINATIONS SERVED BY LPVs



Capabilities offered to the contacts established Specifically done to engage Estonia, Luxembourg and Latvia









AVIATION Pilot training: simulators on the pitfall

Flight Simulation Training Devices

- These play a key role in FCL
 - New Air Crew regulation: RNP APCH added in FSTD qualification
- Identification of principal manufacturers and operators in EU: identification of industry's readiness
- **Develop material** to facilitate that adequate references on EGNOS are available to ATOs and air operators, covering all aspects of pilot training.



LPV demonstrator at WAC 2016









AVIATION Helicopters: paving the way for PinS

CAT H and Point in Space LPV approaches

- 1. Identification and characterisation of landing sites: airspace classification, ATS availability, infrastructure, location
- 2. Identification of operators: SAR, HEMS, offshore (REGA, AirGreen, Norsk Ambulance, CHC, DRF, Bristow, NHV...)
- 3. Identification of challenges for implementation



NHV H175 during offshore operations from Aberdeen



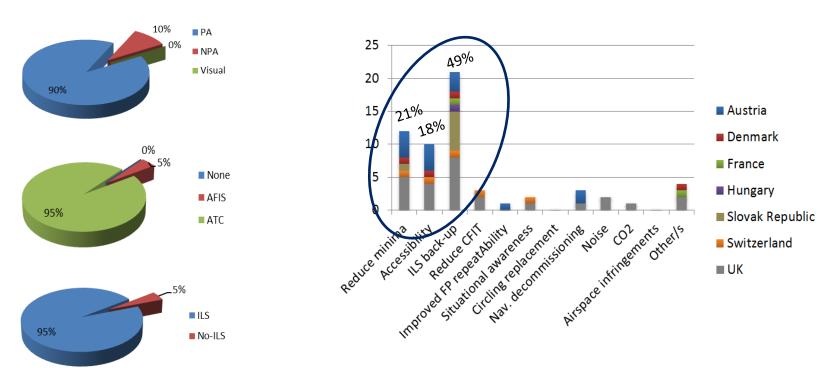






AVIATION LPV-200: understanding the need

Analysis of the first 42 IAPs known plans











AVIATION Maintaining the appetite for EGNOS in all aviation segments...

- Large transport
 - Airbus Commercial Aircraft: tailored assessments for A320 customers
- Regional Aviation
 - Participation in ERA Operations Advisory group
 - Customised **Business Cases and analyses of destinations** for several operators
- Business Aviation
 - Contacts established at EBACE: EBAA, Textron, Bombardier, Dassault, operators...
 - Dissemination of LPV Training and updated LPV Ops Approval guidelines
- Rotorcraft
 - Airbus Helicopters: EGNOS seminar at Donawörth premises









AVIATION On-line tools to foster EGNOS adoption

Operators business case (Results) Savings, year #1 (constant euros)						EGNOS Business Case Tool Just in 4 steps							¥ EBCAST t
								Res	ults a	re e	xpor	table!	
verage fuel flow	291 gph			Tota	Total annual saved				4.26 h				
verage speed	402.00 k	402.00 kts				Annual fuel saved			4887.98 €				
ngine reserve	295 \$/hr	295 \$/hr			Annual engine reserve saved			904.23€					
ome base time saved	ed 0				Oth	Other savings			4550.32€				
dditional time saved	ived			4.26 hrs			Total annual savings			10342.53€			
irports business case (Re Savings of disruption cos			euro)	2020	2021	2022	2023	2024	2025	2026	2		
RW end #1. Avoided disruptions	2.9	3.5	4.3	6.8	15.8	36.8	48.7	59.4	66.1	73.6	8		
	1891€	2306€	2810€	4469€	10421€	24304€	32202€	39253€	43689€	48624€	541		
RW end #1. Savings due to avoided DDC													

Free on-line access at the **NEW EGNOS USER SUPPORT WEBSITE.**









AVIATION On-line tools to foster EGNOS adoption

<section-header>

More on the pipeline! (Computer Based Training, on-line simulator...)

Free on-line access to all tools and docs at the **NEW EGNOS USER SUPPORT WEBSITE**









ESSP)

AVIATION





5







Table of Contents

- GSA Adoption Strategy overview
- o EGNOS in Aviation
- o EGNOS in Maritime
- o EGNOS in Rail
- EGNOS in Agriculture
- EGNOS in Surveying











EGNOS in maritime

EGNOS Multimodal Adoption Plan Priorities for 2016

Actions & Tools placed to foster EGNOS adoption









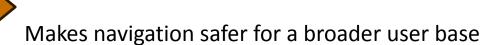


EGNOS in Maritime

How EGNOS helps



Contributes to the reduction of the number of accidents thanks to enhanced precise positioning, especially in tight waters



Help improve traffic management without costly ground infrastructure investment



Help with casualty analysis











MARITIME EGNOS Multimodal Adoption plan 2016 Priorities

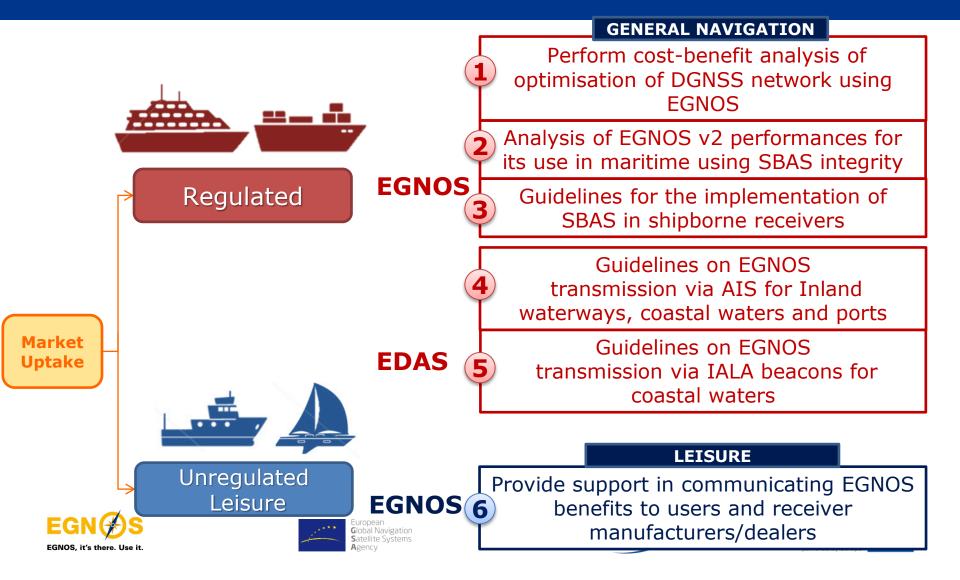




Table of Contents

EGNOS in maritime

EGNOS Multimodal Adoption Plan Priorities for 2016

Actions & Tools placed to foster EGNOS adoption











Maritime Guidelines to tranmist EGNOS corrections via IALA beacons & AIS stations

 Proposal of high level architectures of an EGNOS based DGNSS service over IALA beacons and AIS using EGNOS SIS or EDAS

Finisterre DGPS station

 EGNOS based VRS DGNSS service over IALA beacons and AIS.



DGNSS station: GNSS receiver + MF transmitter. Courtesy: MxMarine













Maritime Ready to develop CBAs for IALA beacons & AIS stations recapitalisations

Objective:

- To provide a quantitative analysis of the incurred costs and benefits due to the modifications to introduce EGNOS, in comparison with current deployments.
- To determine options that provide the best approach in terms of costs.
- Two different types of analysis are proposed:
 - Generic CBA
 - **General Specific CBA**



Key point:

• Close contact with Maritime Authorities and other AtoN providers. Their feedback is essential to fine tune the assumptions and estimations made in the generic CBA.











Sub-group in EMRF to ensure an European common and harmonized approach for the Services provision aspects in the EGNOS introduction in the Maritime domain











Maritime Preparing the guidelines for Rx manufacturers

- Working on the "Draft Guidelines for Manufacturers for the Implementation of SBAS in Shipborne Receivers":
 - To establish the minimum set of SBAS messages to be processed by an SBAS receiver for the maritime sector to be compliant with the IMO Resolution A.1046.
 - ✓ Presentation in RTCM SC-104 and SC-131.
 - ✓ Creation of a SBAS subgroup in RCTM SC-104.









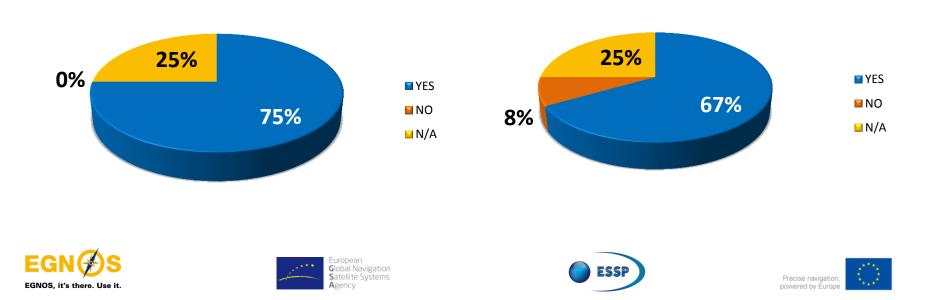




Identification of GNSS-based equipment used in SOLAS

SBAS compatible

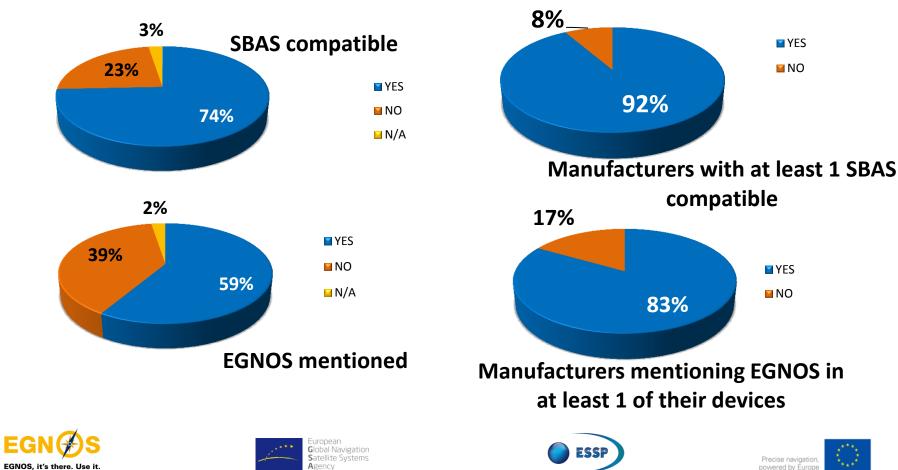
More than 90% of the authorised manufacturers to provide SOLAS GNSS-based equipment have at least 1 receiver SBAS-enabled and 71% mention EGNOS.



EGNOS mentioned

Maritime: identify EGNOS compatible equipment non-SOLAS

** Identification of GNSS-based equipment used in non-SOLAS vessels



powered by Euro



Maritime: promoting success stories

- EGNOS is well-known and used by regatta crew
- Regatta ships (as the ones in 52 Super Series -technologically avant-garde-) are equipped with EGNOS compatible equipment.



EGNOS sponsorship and promotion:

The EGNOS 52 Super Series Cascais Cup (October 11th - 15th, 2016).









- GSA Adoption Strategy overview
- o EGNOS in Aviation
- o EGNOS in Maritime
- EGNOS in Rail
- EGNOS in Agriculture
- o EGNOS in Surveying











EGNOS in rail

• EGNOS Multimodal Adoption Plan Priorities for 2016

Actions placed to foster EGNOS adoption









EGNOS in Rail



The future:

EGNOS is key for safety relevant railway applications!

- integrity delivered by EGNOS can be the enabler of GNSS based positioning in railway signalling in Europe
 accuracy improved by EGNOS is offering improved precision of positioning for free, which can further contribute to efficiency of train localisation in ERTMS
- Due to difficult rail environment any safety relevant GNSS based solution must be complemented by additional sensors to cover availability gaps

EGNOS V3 under development, offering multifrequency/multiconstellation augmentation will further improve accuracy and reliability of the positioning information



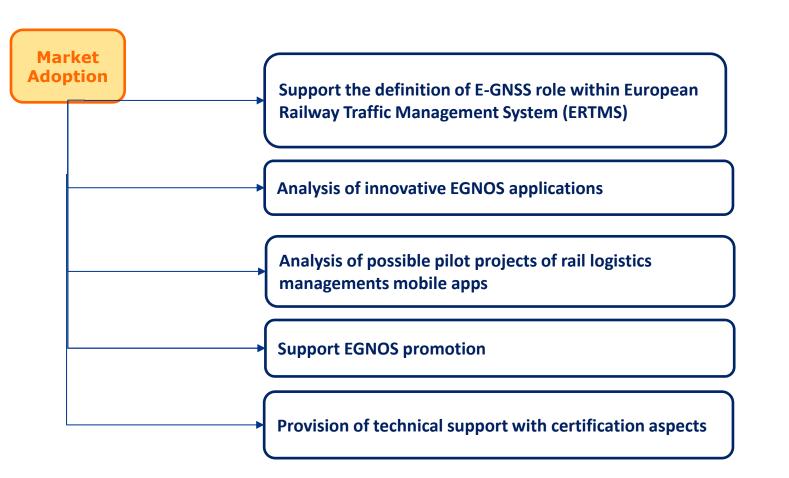








EGNOS Multimodal Adoption plan 2016 Priorities













EGNOS in rail

EGNOS Multimodal Adoption Plan Priorities for 2016

Actions placed to foster EGNOS adoption











Rail: promote EGNOS so it is used means

... support GSA in fora/groups with technical info on EGNOS ✓ UNISIG - NGTC WP7



... Explore possibilities for

✓ Inter Freight Transport

- ✓ Non-safety of life applications in rail:
- Location of GSM-R reports
- Track Worker Protection
- Driver advisory systems

...keep contact with stakeholders, gather feedback, attend key events











- GSA Adoption Strategy overview
- o EGNOS in Aviation
- o EGNOS in Maritime
- o EGNOS in Rail
- EGNOS in Agriculture
- EGNOS in Surveying











EGNOS in agriculture

EGNOS Multimodal Adoption Plan Priorities for 2016

$\,\circ\,$ Tools & Actions placed to foster EGNOS adoption









EGNOS in Agriculture



Applications

- Variable rate applications
- Tractor guidance for operations such as spraying
- Virtual fencing
- Post-harvest pick-up
- Field boundary mapping (CAP)
- Individual livestock positioning and supervised tracking



How EGNOS helps

- Enhance precision without costly investments
- Eliminate waste and over-application of fertilisers and herbicides
- Save time and reduce fatigue
- Extend equipment lifetime by optimising usage,
- optimise crop yields and increase profit margins



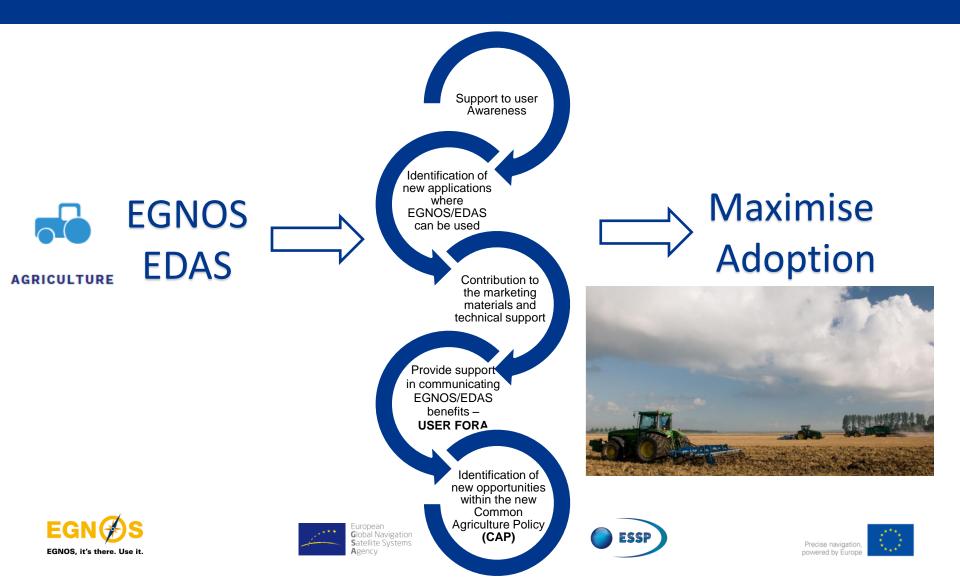


GSA priorities Utilization of EGNOS in Common Agricultural Policy (CAP)





AGRICULTURE EGNOS Multimodal Adoption plan 2016 Priorities





EGNOS in agriculture

EGNOS Multimodal Adoption Plan Priorities for 2016

 $\,\circ\,$ Tools & Actions placed to foster EGNOS adoption









Agriculture User Awareness Campaigns

How to configure EGNOS & EDAS receivers

TopCon AGI-4Ag Leader GPS6500Trimble CFX-750SF 3000Image: Second Se

Presented in Geospatial World Forum 2016, Rotterdam



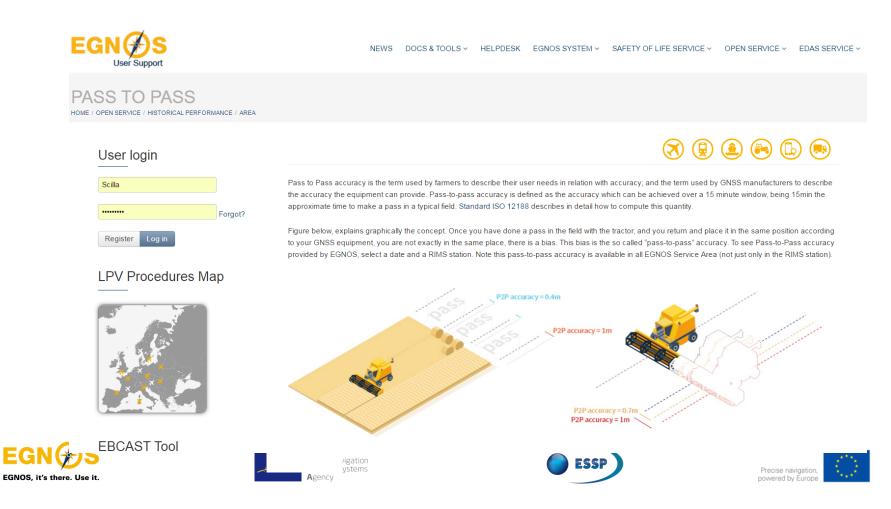






Agriculture Marketing material

PASS TO PASS Accuracy Available on EGNOS User Support WEBSITE



Agriculture New applications: farming insurance

Measuring areas on the field: expert opinion for farming assurance



- GNSS, EGNOS in particular, known and used for expert assurance: **key tool for their work**
- Key actors: agriculture engineers
 - Non regulated activity
 - Liberal proffesion
- New actors to influence: Training program in relation with GNSS (EGNOS in particular) provided in Agricultural Schools









Agriculture In touch with agriculture community

Many farming fora in EU: farmers share opinions and EGNOS is there!

Currently identifying main fora, user association and relevant user groups in EU. They represent a valuable source for user feedback, and a direct way to communicate EGNOS/EDAS benefits

The farming forum:

"I've accidently drilled with Egnos before. Lines are still perfectly straight and it appears reasonable, but when the crop comes up you'll find your tramlines marginally further apart than you intended if you aren't careful....and that error increases across the field."

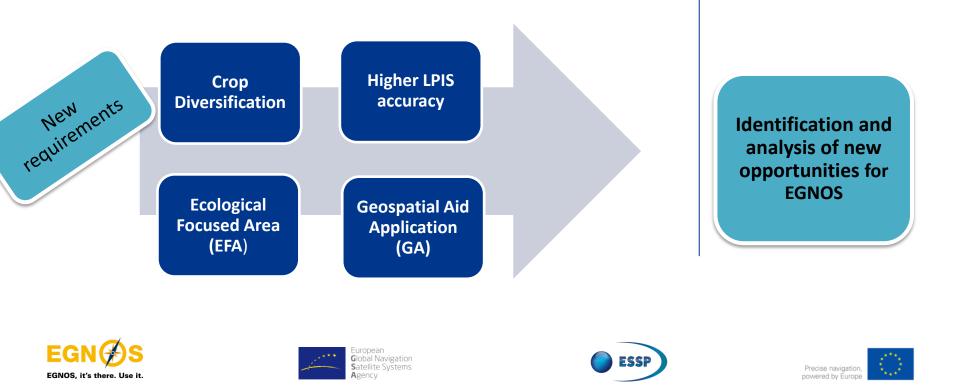






Agriculture CAP reform, new opportunities

The current reform of **Common Agriculture Policy (CAP)** brings new requirements which directly affect the way how farmers in Europe will claim aid for agricultural parcels and other elements in their aid applications as well as subsequent process of administration and control of area-related payments.



- GSA Adoption Strategy overview
- o EGNOS in Aviation
- o EGNOS in Maritime
- o EGNOS in Rail
- EGNOS in Agriculture
- EGNOS in Surveying











EGNOS in Surveying

EGNOS Multimodal Adoption Plan Priorities for 2016

 $\,\circ\,$ Tools & Actions placed to foster EGNOS adoption









EGNOS in Surveying/Mapping



EGNOS EDAS



EGNOS, it's there. Use it.

How EGNOS helps

- An effective option for a wide range of mapping applications where both metre accuracy and real-time positioning is adequate
- It's free and does not require any installation of hardware nor investment in ground infrastructure nor ongoing subscriptions
- Most new GNSS devices are EGNOS-enabled
- Covers the majority of Europe, with no white spots

GSA priorities

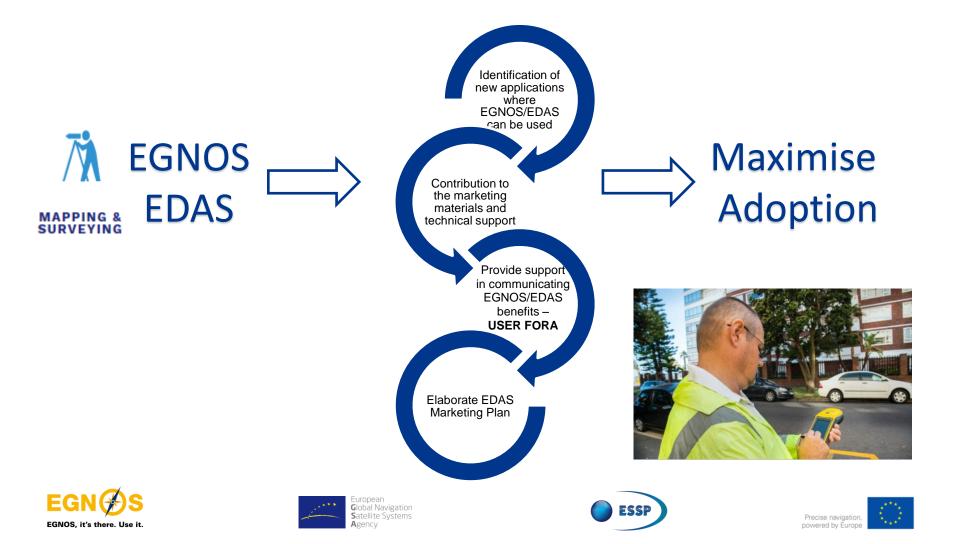
Increase the usage of EGNOS free corrections Turn mapping into a more accessible activity Identify further user needs in cooperation with surveying associations Prepare EDAS Marketing Plan with the list of actions to increase EDAS awareness







Surveying/mapping EGNOS Multimodal Adoption plan 2016 Priorities





EGNOS in Surveying

EGNOS Multimodal Adoption Plan Priorities for 2016

 $\,\circ\,$ Tools & Actions $\,$ placed to foster EGNOS adoption











Surveying/mapping New applications

Analyzing existing regulation

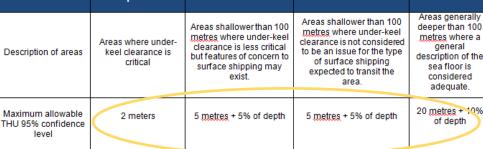
ICAO Doc 9674-AN/946 -Aeronautical data quality requirements



Obstacles in th take-off areas	1 n	1 or 1 ft s	urveyed			
Obstacles in the circling areas and at the aerodrome/heliport			1 m o: 1 ft surveyed			
Obstacles en-route, elevations 3 m (10 ft) surveyed						
Order	Special	1a		1	b	2
Description of areas	Areas where under- keel clearance is critical	Areas shallower than 100 metres where under-keel clearance is less critical but features of concern to surface shipping may exist.		metres where under-keel clearance is not considered to be an issue for the type		Areas generally deeper than 100 metres where a general description of the sea floor is considered



IHO S44 – Standards for Hydrographic Surveys



Natural habitats Natura 2000



"The spatial cartographical accuracy may not be less than 1.0 mm at 1:50000 which is equivalent to 50 m on the ground when compared to the original"



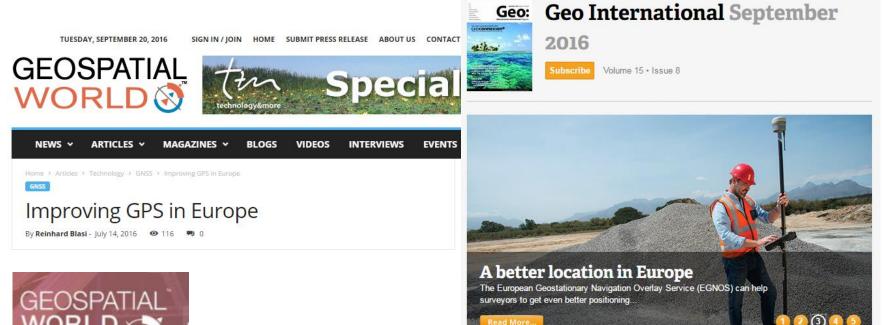








Surveying/mapping Marketing material





HAMBURG 2016 INTERGEO

11 – 13 OCTOBER GLOBAL HUB OF THE GEOSPATIAL COMMUNITY











Surveying/mapping Communicating benefits to GIS users

GIS & GNSS: gathering contacts, user groups, fora



@Kate: SBAS is Satellite Based Augmentation System. WAAS/EGNOS is a form of SBAS. It is actually a differential correction service. Without SBAS, your GPS

Using GIS (ArcGIS tool) applications to promote EGNOS

















Manuel Lopez Martinez, GSA Manuel.LOPEZMARTINEZ@gsa.europa.eu

Katerina Strelcova, GSA Katerina.STRELCOVA@gsa.europa.eu

> Sofía Cilla, ESSP sofia.cilla@essp-sas.eu

Egnos-adoption@essp-sas.eu

THANK YOU!